ISO/TC 207 N1115

ISO TC 207 WG9 N019

Date: 2014-06-10

ISO/CD 14055

ISO TC 207/WG 9

Secretariat: Vacant

ISO/AWI 14055-1 Guidelines for establishing good practice for combating land degradation and desertification - Part 1 Good practice framework

Élément introductif — Élément central — Élément complémentaire

Warning

This document is not an ISO International Standard. It is distributed for review and comment. It is subject to change without notice and may not be referred to as an International Standard.

Recipients of this draft are invited to submit, with their comments, notification of any relevant patent rights of which they are aware and to provide supporting documentation.

Document type: International Standard Document subtype: Document stage: (30) Committee Document language: E

Copyright notice

This ISO document is a working draft or committee draft and is copyright-protected by ISO. While the reproduction of working drafts or committee drafts in any form for use by participants in the ISO standards development process is permitted without prior permission from ISO, neither this document nor any extract from it may be reproduced, stored or transmitted in any form for any other purpose without prior written permission from ISO.

Requests for permission to reproduce this document for the purpose of selling it should be addressed as shown below or to ISO's member body in the country of the requester:

[Indicate the full address, telephone number, fax number, telex number, and electronic mail address, as appropriate, of the Copyright Manger of the ISO member body responsible for the secretariat of the TC or SC within the framework of which the working document has been prepared.]

Reproduction for sales purposes may be subject to royalty payments or a licensing agreement.

Violators may be prosecuted.

Contents

Forewordv				
Introductionvi				
1	Scope1			
2	Normative references Error! Bookmark not defined.			
3	Terms and definitions1			
3.1	General terms related to combating land degradation and desertification			
3.2	Terms related to land			
4 4.1	Principles General			
4.2	Sustainable development	.6		
4.3	Transparency			
4.4 4.5	Social responsibility Partnership			
4.6	Scientifically based			
4.7 4.8	Good governance Alignment with national and international initiatives	.7		
4.8 4.9	Respect for human rights			
5	Framework for identification of good practices to combat land degradation and			
-	desertification			
5.1 5.2	General Drivers of land degradation and desertification			
5.2 5.2.1	Overview of natural and anthropogenic factors affecting the function of ecosystems			
5.2.2	Examples of natural drivers of land degradation and desertification			
5.2.3	Examples of anthropogenic factors that contribute to land degradation and desertification	0		
5.3	Forms of land degradation	10		
5.3.1	Soil erosion			
5.3.2 5.3.3	Deterioration of soil chemical properties1 Deterioration of soil physical properties1			
5.3.4	Degradation of soil water properties			
5.3.5	Degradation of ecosystem structure and biodiversity	12		
6	Guidelines for establishing good practices and monitoring their implementation	13		
6.1 6.1.1	Objectives for good practice to combat land degradation and desertification			
6.1.2	Objectives to consider when developing good practice	13		
6.2	Identifying applicable good practices			
6.2.1 6.2.2	Identify regionally relevant land degradation and desertification drivers			
6.2.3	Criteria for good practices to minimise risks of land degradation and desertification	14		
6.3	Implementation of good practices			
6.3.1 6.3.2	Framework for implementation of good practice			
6.3.3	Monitoring the implementation of good practices	15		
6.3.4	Review			
6.3.5	Communication			
Annex A.1	A (informative) Methodology used to develop the vocabulary			
A.1 A.2	Concept relationships and their graphical representation			
A.2.1	General			
A.2.2	Generic relation	17		

A.2.3 A.2.4 A.3	Partitive relation Associative relation Concept diagrams			
Annex B (informative) Natural factors contributing to land degradation				
B.1	General	21		
B.2	Weather and climatic factors			
B.2.1	General			
B.2.2	Extreme rainfall events			
B.2.3	Extreme temperature events			
B.2.4	Wildfires			
B.3	Land and soil factors			
B.3.1	Soil properties			
B.4	Biodiversity	Error! Bookmark not defined.		
Annex C (informative) Anthropogenic factors contributing to land degradation				
C.1	General			
•				
Annex D.1	D (informative) Key sources of additional relevant information			
D.1 D.2	ISO standards and reports			
D.2 D.2.1	International conventions and guidance UNCCD			
D.2.1 D.3	Examples of national guidance and documents			
D.3 D.3.1	National standard/guidelines for China			
D.3.1 D.3.2	National standard/guidelines for Egypt			
Bibliography				

Foreword

ISO (the International Organization for Standardization) is a worldwide federation of national standards bodies (ISO member bodies). The work of preparing International Standards is normally carried out through ISO technical committees. Each member body interested in a subject for which a technical committee has been established has the right to be represented on that committee. International organizations, governmental and non-governmental, in liaison with ISO, also take part in the work. ISO collaborates closely with the International Electrotechnical Commission (IEC) on all matters of electrotechnical standardization.

The procedures used to develop this document and those intended for its further maintenance are described in the ISO/IEC Directives, Part 1. In particular the different approval criteria needed for the different types of ISO documents should be noted. This document was drafted in accordance with the editorial rules of the ISO/IEC Directives, Part 2 (see www.iso.org/directives).

Attention is drawn to the possibility that some of the elements of this document may be the subject of patent rights. ISO shall not be held responsible for identifying any or all such patent rights. Details of any patent rights identified during the development of the document will be in the Introduction and/or on the ISO list of patent declarations received (see www.iso.org/patents).

Any trade name used in this document is information given for the convenience of users and does not constitute an endorsement.

For an explanation on the meaning of ISO specific terms and expressions related to conformity assessment, as well as information about ISO's adherence to the WTO principles in the Technical Barriers to Trade (TBT) see the following URL: Foreword - Supplementary information

The committee responsible for this document is Technical Committee ISO/TC 207, Environmental management systems, Combat of land degradation and desertification.

ISO 14055 consists of the following parts,

ISO/AWI 14055-1 Guidelines for establishing good practice for combating land degradation and desertification - Part 1 Good practices framework

ISO/TR 14055-2 Guidelines for establishing good practice for combating land degradation and desertification — Part 2: Regional case study examples

The purpose of ISO 14055-1 is to provide guidelines for developing good practices to combat land degradation and desertification in arid and non-arid regions. ISO 14055-2 provides regional case studies illustrating application of the Part 1 framework to a range of land degradation cases.

Introduction

Land degradation and desertification are fundamental and persistent problems that have long been recognised. Land degradation and desertification are caused by climate variability (e.g. drought and floods), and unsustainable human activities, such as over-cultivation, overgrazing, deforestation, over extraction of water and inappropriate irrigation practices. These causes can lead to loss of vegetation and biodiversity, declining water supply and water quality, soil erosion, loss of soil fertility and soil structure and soil salinization. The consequences in the medium to long term are loss of agricultural and economic productivity, loss of soil health and function and loss of ecosystem services, including biodiversity loss, and adverse social impacts.

Land degradation is estimated to affect up to 20% of the world's drylands (Millennium Ecosystem Assessment, 2005), and 22% of cropland, pasture, forests and woodlands globally (FAO, 2008). In addition, one third of the earth's population, i.e. 2 billion people, are potential victims of the increasing effects of desertification (UNEP, 2007). Land degradation is both a significant driver of climate change through emissions of carbon dioxide to the atmosphere and change in surface albedo, and is predicted to be exacerbated by climate change. Degradation and desertification greatly reduce ecosystem resilience to climate change.

Land degradation affects productivity, and impacts directly on the livelihood and health of land holders and, in extreme cases, causes loss of life. Societies suffer from decreased access to adequate supplies of clean water, deterioration in air quality, threats to food security and declining economic status. These effects can be felt at all scales from the local to the global and all people but especially the poor.

Recognising the significance of land degradation leading to desertification in dryland areas, the United Nations Convention to Combat Desertification (UNCCD) was developed to combat desertification and mitigate the effects of drought in developing countries, particularly in sub-Saharan Africa. The UNCCD recognises desertification as a social and economic issue as much as an environmental concern. Therefore, it has a major focus on fighting poverty and promoting sustainable development in areas at risk of desertification. Parties to the UNCCD agreed to implement national, sub-regional, and regional action programmes, and to seek to address causes of land degradation, such as unsustainable land management.

The purpose of this part of ISO 14055 is to provide guidelines for developing good practices to combat land degradation and desertification in arid and non-arid regions. This part of ISO 14055 is intended to complement and support the activities of the UNCCD by providing guidance to land managers and their advisers on the establishment of good management practices that, when implemented, will reduce the risk of land degradation and desertification and assist in rehabilitation of lands affected by degradation. ISO 14055 seeks to extend this guidance to non-arid lands and provides a framework for the identification of good practices in land management relevant to all land types and climate zones, and for monitoring and reporting the implementation of good practices at the local level.

This part of ISO 14055 seeks to provide a flexible approach for implementation of good practices to combat land degradation and desertification by allowing for different types and scales of activities so that the guidance in this part of ISO 14055 can be applied to all activities and be relevant to public and private use. It aims to be applicable to the range of geographical, climatic, cultural and other circumstances. Figure 1 illustrates the relationship between the guidelines for developing good practices presented under this part of ISO 14055 with Environmental Management Systems and Good Practice programs as they apply to land management. Annex D provides a list of relevant references for sources of additional information on good practice for combating land degradation and desertification.

Provision of guidance on establishing good practices for managing land degradation and desertification benefits both land users and the wider community and can assist in increasing their resilience to climate change. It can also complement government policies to combat land degradation and desertification and contribute to objectives of parties to the UNCCD.

ISO/TC 207 N1115 ISO/CD 14055

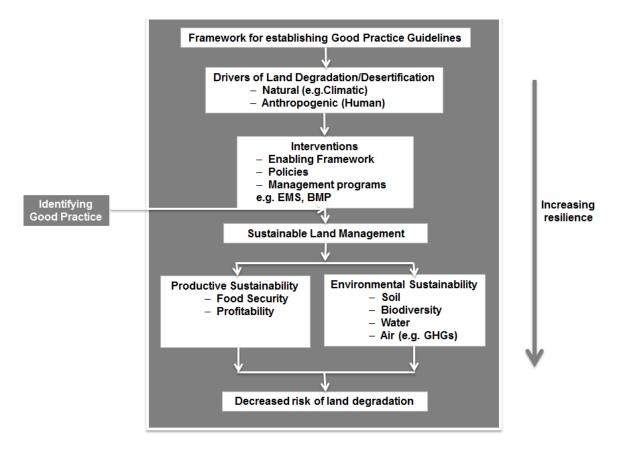


Figure 1 – Overview of approach in this part of ISO 14055 for developing guidelines for establishing good practices for combating land degradation and desertification.

(EMS: Environmental Management System; BMP: Best Management Practice; GHG: Greenhouse Gas)

ISO/TC 207 N1115

Environmental managmeent — Guidelines for establishing good practice for combating land degradation and desertification

1 Scope

This part of ISO 14055 provides guidelines for establishing good practices in land management to prevent or minimize land degradation and desertification. It does not include management of coastal wetlands.

This part of ISO 14055 defines a framework for identifying good practices in land management, based on assessment of the drivers of land degradation and risks associated with current and past practices. Guidance on monitoring and reporting implementation of good practices is also provided.

This part of ISO 14055 is intended for use by private and public sector organizations with responsibility for land management and will allow an organization to communicate implementation of good practices.

2 Terms and definitions

For the purposes of this document, the following terms and definitions apply. Annex A describes the methodology used to develop the terms and definition vocabulary.

2.1 General terms related to combating land degradation and desertification

2.1.1

ecosystem

dynamic complex of plant, animal and micro-organism communities and their non-living environment interacting as a functional unit

[SOURCE: Convention on Biological Diversity (CBD), Article 2.]

2.1.1.1

agroecosystem

dynamic association of crops, pastures, livestock, other flora and fauna, atmosphere, soil, and water

NOTE:: Agroecosystems are contained within larger landscapes that include uncultivated land, drainage networks, rural communities and wildlife.

[SOURCE: Environmental Monitoring and Assessment Program – EMAP/United States Environmental Protection Agency - EPA (http://www.epa.gov/emap/html/data/agroland/)]

2.1.2

biodiversity

variability among living organisms from all sources including, among others, terrestrial, marine and other aquatic ecosystems and the ecological complexes of which they are part

NOTE: Biodiversity includes diversity within species, between species and of ecosystems.

[SOURCE: Convention on Biological Diversity (CBD), Article 2.]

2.1.3

habitat

place or type of site where an organism or population naturally occurs

ISO/TC 207 N1115

[SOURCE: Convention on Biological Diversity (CBD), Article 2.]

2.1.4

capacity building

process of unleashing, strengthening and maintaining the ability of people, organizations and society as a whole to manage their affairs successfully

(SOURCE: Organization for Economic Co-operation and Development - OECD/DAC)

2.1.5

off-site effect

impact on the environment that occurs away from the site of the immediate intervention on an ecosystem

EXAMPLE Sediment loads into coastal marine systems due to land degradation at the source of a stream or river.

NOTE: The concept of off-site effect may also be used to describe impacts in the future of a current intervention.

2.1.6

environmental degradation

reduction of an ecosystem's or habitat's ability to support its natural biota

2.1.7

forest

forest land spanning more than 0,5 hectares with trees higher than 5 meters and a canopy cover of more than 10 percent, or trees able to reach these thresholds in situ, not including land that is predominantly under agricultural or urban land use

NOTE: Forest can be (further) defined in legislation, where definitions can differ between countries. In case no legal definition for forest applies, the further detailing by the Food and Agriculture Organization of the United Nations (FAO) (see source) applies. According to FAO stands in agricultural production systems, such as fruit tree plantations, oil palm plantations and agroforestry systems when crops are grown under tree cover, are excluded.

Drafting note: This definition is from ISO CD 13605

2.1.8

deforestation

direct human-induced conversion of forest land to non-forest land

[SOURCE: United Nations Framework Convention on Climate Change, 2006]

2.1.9

desert

dry, barren and often sandy region with sparse vegetation that received less than 250 mm of sporadic rainfall annually

[SOURCE: Adapted from Commission for Controlling the Desert Locust in the Central Region (CRC), FAO, 2009, TRG (A16.22) / KCCM, FAO, 2009]

2.1.10

salinization

increase in salt concentration in an environmental medium, notably soil

NOTE: Salinization is also known as salination.

[SOURCE: Glossary of Environmental Statistics, Studies in Methods, Series F, N° 67, United Nations, New York, 1997.]

2.1.11

drought

naturally occurring phenomenon that exists when precipitation has been significantly below normal recorded levels, causing serious hydrological imbalances that adversely affect land resource production systems

[SOURCE: United Nations Framework Convention on Climate Change, 2006]

2.1.12

desertification

land degradation in arid, semi-arid and dry sub-humid areas resulting from various factors, including climatic variations and human activities

[SOURCE: United Nations Convention to Combat Desertification, Article 1a.]

NOTE:: Land is desertified when it can no longer support the same plant growth it had in the past, and the change is permanent on a human time scale.

2.1.13

landslide

geological phenomenon which includes a range of ground movements, such as rockfalls, deep failure of slopes and shallow debris flows, which can occur in offshore, coastal and onshore environments.

2.1.14

soil acidification

a decrease of the acid neutralization capacity of the soil solids.

2.2 Terms related to land

2.2.1

land

terrestrial bio-productive system

NOTE: The bio-productive system comprises soil, plant cover, other biota, and the ecological and hydrological processes that operate within the system.

[SOURCE: Adapted from United Nations Convention to Combat Desertification/Land Degradation and Desertification (UNCCD/LDD), 1994.]

2.2.1.1

rangeland

grassland and open woodland suitable for grazing

NOTE:: Land on which the indigenous vegetation is predominately grasses, forbs and shrubs and is managed as a natural ecosystem.

[SOURCE: Adapted from United Nations Convention to Combat Desertification/Land Degradation and Desertification (UNCCD/LDD), 1994.]

2.2.1.2

wetland

land with water, whether natural or artificial, permanent or temporary, that is static or flowing, brackish or salt

EXAMPLES Marsh, fen, peat land, pans, dams.

NOTES::

- 1. Examples of wetlands included in this standard are marsh, fen, peatland and pans.
- 2. Coastal wetlands are excluded from this standard; these include areas of marine water whose depth at low tide does not exceed 6 m.

ISO/TC 207 N1115

2.2.1.3

arable land

land under temporary agricultural crop, temporary meadows for mowing or pasture, land under market and kitchen gardens and land temporarily fallow

[SOURCE: Adapted from FAOSTAT, Food and Agriculture Organization of the United Nations Glossary]

2.2.1.4

peatland

land consisting largely of peat or peat bogs

2.2.2

grazing management plan

strategy that a land manager uses to ensure that rangeland is being used sustainably

2.2.3

grazing pressure

intensity of grazing on a particular pasture or range parcel

NOTE:: Grazing pressure is related to stocking density; if a particular parcel of pasture has recommended stocking density of 1,4 head per hectare, this means that pasture can sustainably (without compromising the quality of the pasture over the long-term) support 1,4 cattle per hectare.

2.2.4

soil organic matter

product of on-site biological decomposition

NOTES:

- 1. Soil organic matter is made up of plant and animal residues in different stages of decomposition, as well as cells of soil microorganisms.
- 2. Humus is assumed to be the end product of decomposition.

2.2.5

crust

thin, compact, continuous layer of non-aggregated soil particles on the surface of tilled and exposed soil

NOTES:

- 1. Soil crusting is also associated with biological and chemical factors.
- 2. A biological crust is a living community of lichen, cyanobacteria, algae, and moss growing on the soil surface that bind the soil together.
- 3. A precipitated, chemical crust can develop on soils with high salt content.

2.2.6

land degradation

reduction or loss, in arid, semi-arid, dry sub-humid and non-arid areas, of the biological or economic productivity and complexity of reined cropland, irrigated cropland, rangelands, pasture, forest and woodlands

NOTE:: Land degradation can result from land uses or from a process or combination of processes, including processes arising from human activities and habitation patterns such as :

- a) soil erosion caused by wind and/ or water,
- b) deterioration of physical, chemical and biological or economic properties of soil, and
- c) long term loss of natural vegetation.

[SOURCE: Adapted from United Nations Convention to Combat Desertification/Land Degradation and Desertification (UNCCD/LDD), 1994.]

2.2.7

land management

process of controlling use and development of land resources

EXAMPLE Forest thinning and burning of grasslands.

2.2.7.1

good practice

approach that produces measurable impacts towards achievement of development outcomes while being environmentally sound, socially just, culturally sensitive, economically viable and technically practical

[SOURCE: Food and Agriculture Organization, 2009].

2.2.7.2

monitoring

observing activities in progress to ensure they are on-course and on-schedule in meeting objectives

2.2.7.3

risk assessment

evaluation of the short-term and long-term risks associated with a particular activity or hazard, usually compared to benefits in a cost-benefit analysis

[SOURCE: United Nations Conference on Environment and Development (UNCED) in Rio de Janeiro, June 3-14, 1992]

2.2.7.4

sustainable development

development that meets the needs of the present without compromising the ability of future generations to meet their own needs

[SOURCE: World Commission on Environment and Development, 1987]

2.2.7.5

sustainable use

use of the components of biological diversity in a way and at a rate that does not lead to the long-term decline of biological diversity, thereby maintaining its potential to meet the needs and aspirations of present and future generations

[SOURCE: Convention on Biological Diversity (CBD), Article 2]

2.2.8

water table

upper surface of groundwater, below which soil is saturated with water

NOTE:: Water fills all voids and interstices where the pressure of water in the soil equals the atmospheric pressure

[SOURCE: Adapted from http://www.businessdictionary.com]

2.2.9

watershed

area or region drained by a water body

NOTE:: A watershed has a ridge of land that separates waters flowing to different rivers, basins or seas

2.2.10

weathering

breakdown of rocks into smaller particles

Notes:

- 1. Any of the chemical or mechanical process by which rocks exposed to the weather undergo chemical decomposition and physical disintegration.
- 2. Agents of weathering include water, wind, rain, snow, cold, etc.

3 Principles

3.1 General

The following principles are the basis for the guidance in this part of ISO 14055 and for its application.

When developing good practices for combating land degradation and desertification in accordance to the guidance provided in this part of ISO 14055, the overall objective is to maximise the sustainability of land management so as to maintain or improve productivity, biodiversity and other ecosystem services. Respect for the principles set out in this clause will assist in developing and implementing good practice that is consistent with the needs of stakeholders and their economic, social, cultural and spiritual values for the land on which they live.

3.2 Sustainable development

Good practices for combating land degradation and desertification contribute to sustainable development by balancing economic, social, and environmental progress within the limits of the earth's natural resources and seeking to manage land for productivity and ecosystem services while avoiding burden shifting to other regions or other times.

3.3 Transparency

In developing good practices for combating land degradation and desertification there is a need for open, comprehensive and understandable presentation of all relevant information to allow stakeholders to make decisions on use of the good practices with reasonable confidence.

[Adapted from ISO 14040:2006, 3.7 and ISO 14064-1, 3.6]

3.4 Social responsibility

In developing good practices for land management to combat land degradation and desertification, it is important to take account of the impacts of decisions and actions on society and the environment through behaviour that takes into account:

- the rights of land users to derive economic benefit from their land.
- the expectations of stakeholders e.g. land managers, small scale farmers and indigenous communities
- environmental sustainability of the ecosystem, including the land
- compliance with applicable law and consistent with relevant international agreements; and is practised in all aspects of land management.

A good practice framework for prevention of land degradation should be developed in consultation with stakeholders and should be responsive to the views and needs of all stakeholders, including indigenous peoples, local communities and vulnerable groups. The participation of stakeholders in developing a good practice framework should be encouraged.

Adapted from ISO 26000

3.5 Partnership

Good practices should allow for opportunities for stakeholders to cooperate in partnerships to enhance their efforts in combating land degradation and desertification

3.6 Scientifically based

3.6.1 First preference

When making decisions on good practices to combat land degradation and desertification, preference should be given to knowledge based on natural science (physics, chemistry, biology) and social and economic sciences. Examples of applications of natural science include, but are not restricted to, remote sensing, physical and chemical properties of soils, water resources, and ecosystem characteristics (See A.2.1).

3.6.2 Second preference

If scientific evidence is not available, reference may be made to expert opinion, relevant and valid within the geographical scope of the land being considered.

3.6.3 Third preference

Decisions on good practices for combating land degradation and desertification based on value choices, should only be used if neither a scientific basis exists nor a justification based on other scientific approaches or international conventions is possible, and disclosed.

NOTE Value-choices in good practices for combating land degradation and desertification can relate to selection of data sources, land management practices, and other elements of establishing good practices.

3.7 Good governance

Good practices should take into consideration good governance including:

- a) taking account of availability of resources (human and economic) for implementing good practices to combat land degradation and desertification;
- b) making provision for measuring, monitoring and reporting on good practice implementation;
- c) developing a mechanism for review of implementation of good practices and recommendations for improvement.

3.8 Alignment with national and international initiatives

Good practices for combating land degradation and desertification should be aligned with national initiatives and international guidance from UNCCD *and other international frameworks*.

3.9 Respect for human rights

In developing good practices for land management recognition of both the importance and the universality of human rights should be taken into consideration. Examples would include, but are not restricted to:

- a) The rights of indigenous peoples and vulnerable communities.
- b) The rights of people to continue to derive a livelihood from the land they occupy.

4 Framework for identification of good practices to combat land degradation and desertification

4.1 General

The guidance set out in this section should be taken into account by those in public and private sectors with responsibility for land management and for implementing good practices for combating land degradation and desertification when developing a framework for identifying good practices to ensure that the good practices are effective, practical and consistent with sustainable development.

4.2 Drivers of land degradation and desertification

4.2.1 Overview of natural and anthropogenic factors affecting the function of ecosystems

The following diagram illustrates major natural factors and human activities that affect ecosystem function in a way that could lead to land degradation and desertification. Factors contributing to land degradation and desertification are highly variable and it is not intended to include all contributing factors in the range of ecosystems and circumstances subject to land degradation and desertification.

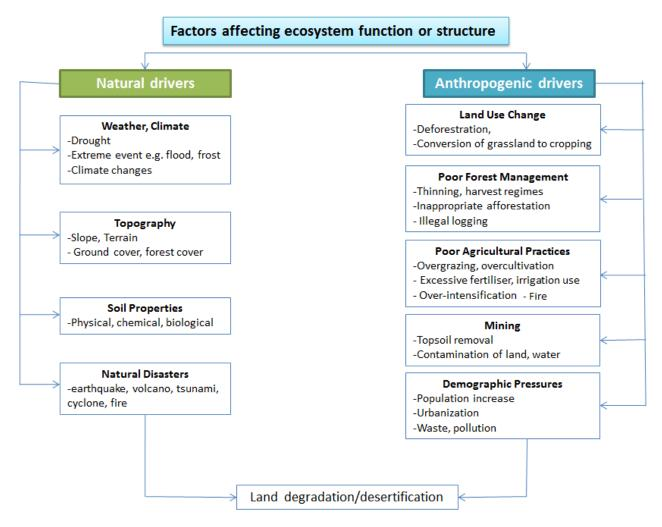


Figure 2 — Examples of major natural and anthropogenic factors that may lead to land degradation and desertification.

4.2.2 Examples of natural drivers of land degradation and desertification

4.2.2.1 General

Identification of natural drivers of land degradation requires observations and understanding of landscape characteristics that increase the vulnerability to loss of productivity and ecosystem functionality when combined with human activities. The following examples illustrate some natural drivers of land degradation and desertification but contributing factors vary between regions and circumstances.

NOTE Annex B provides more information on natural factors that contribute to land degradation and desertification.

4.2.2.2 Weather and climate

Variability in weather and climate and extreme weather events are underlying drivers of land degradation and desertification. Elements to be considered in developing good practices to reduce the risk of land degradation and desertification include the risks of droughts, floods and extreme rainfall events, high solar radiation, extreme temperatures and wind. The threat of land degradation is likely to be exacerbated by climate change due to increasing variability and more frequent and severe extreme events.

4.2.2.3 Topography

Slope and terrain affect run-off and the permeability of the soil and can increase vulnerability of soils to water erosion. Examples of degradation influenced by slope and terrain include landslides, run-off of nutrients and agricultural chemicals and gullying on hill slopes.

4.2.2.4 Soil properties

Soil physical, chemical and biological characteristics including poor soil structure compaction, low organic matter, high salt content, reduced microbial activity affect vulnerability to degradation processes including erosion, loss of structure, poor water-holding capacity and nutrient run-down.

4.2.2.5 Natural disasters

Natural disasters such as wildfires, earthquakes, volcanoes, tsunamis and cyclones can result in changes to soil and vegetation characteristics of ecosystems and lead to biodiversity loss, habitat loss, decline in productivity and other forms of land degradation.

4.2.3 Examples of anthropogenic factors that contribute to land degradation and desertification

4.2.3.1 General

Identification of anthropogenic drivers of land degradation and desertification requires understanding of the impacts of human activities in combination with natural factors that increase the vulnerability of land to loss of productivity and ecosystem function.

NOTE Annex C provides more information on anthropogenic factors that contribute to land degradation and desertification.

4.2.3.2 Land use change

Land use change including deforestation for agriculture or urban expansion and infrastructure, and conversion of permanent pastures to cropping may lead to loss of aboveground and belowground biodiversity, increase in invasive species, loss of soil carbon, decline in soil health, change in landscape hydrology and vulnerability to erosion.

4.2.3.3 Inappropriate forest management

4.2.3.4 Poor forest management practices or afforestation, including illegal logging operations, that does not take into consideration suitability to local conditions and communities can result in loss of

biodiversity, changes in catchment hydrology, increased risk of wildfire, increased risk of water or wind erosion following harvest and long-term negative socio-economic outcomes. Poor agricultural practices

Agricultural practices that are unsustainable and contribute to land degradation and desertification include:

- a) Over-cultivation, which can cause decline in soil structure, depletion of nutrients, loss of soil carbon and decline in water holding capacity.
- b) Overgrazing by domestic livestock, especially in arid and semi-arid rangelands and during drought or dry periods, can result in loss of ground cover, vulnerability to erosion and loss of natural perennial species.
- c) Inappropriate agricultural practices in both irrigated and dryland farming areas where there is risk of salinization can lead to a build-up of salts in the soil and lead to decline in chemical and physical properties and loss of soil microbial activity.
- d) Excessive use of chemical fertilisers on crops or pasture can result in nutrient run-off and leaching causing eutrophication and loss of water quality in freshwater or coastal systems and emissions of nitrous oxide which is a strong greenhouse gas.
- e) Over-intensification of agriculture can lead to decline in soil nutrients and soil health and increases in organic deposition and nutrient concentrations in adjacent water sources.

NOTE Thresholds for defining overgrazing, over-cultivation and risk of salinization will vary regionally and with local conditions.

4.2.3.5 Mining

Mining and other industrial activities may lead to land degradation due to alteration of soil structure through excavation, removal of top soil and aggregates, and dumping of mined soil and contaminated waste. This may lead to the loss of soil fertility, loss of biodiversity and contamination of ground and surface water.

4.2.3.6 Demographic pressures

Demographic pressures including infrastructure development and urbanisation contribute to land degradation through loss of arable lands, changes in hydrology and impacts of human waste and pollution. These pressures will increase with increasing population and competition for land resources and may result in further encroachment on natural ecosystems, forests and agricultural lands.

4.3 Forms of land degradation

4.3.1 Soil erosion

4.3.1.1 Soil erosion by water

Types of water erosion include:

- Surface wash or sheet/inter-rill erosion removes topsoil with loss of nutrients, soil fertility and decrease in infiltration capacity of the soil and accelerated runoff.
- Gully erosion or gullying results in the development of deep incisions, down to the subsoil, due to concentrated runoff.
- Landslides, mudfows or mass movements of soil occur locally but often cause serious damage.
- Riverbank erosion occurs with lateral erosion of rivers cutting into riverbanks.

Offsite degradation effects of water erosion include deposition of sediments, downstream flooding, siltation of reservoirs and waterways, and pollution of water bodies with eroded sediments.

4.3.1.2 Soil erosion by wind

Loss of topsoil by wind action is most common in arid and semi-arid climates, but may also occur in more humid regions. Wind erosion is nearly always preceded by a decrease in the vegetative cover of the soil.

Offsite degradation effects of wind erosion include covering of terrain with windborne particles from distant sources which may contain contaminants from mining activities e.g. mining dust, asbestos.

NOTE In arid and semi-arid climates, natural wind erosion is often difficult to distinguish from human-induced wind erosion; natural wind erosion is often exacerbated by human activities.

4.3.2 Deterioration of soil chemical properties

4.3.2.1 Fertility decline

Fertility decline and reduced organic matter content may occur due to "soil mining" when nutrient removals through harvesting, burning, leaching, etc. are not sufficiently compensated by inputs of nutrients and organic matter through addition of manure, chemical fertilizers and crop residues, or via flooding. This type of degradation may also include nutrient oxidation and volatilisation.

4.3.2.2 Acidification

Acidification occurs due to excessive application of acidic fertilisers or through atmospheric deposition.

4.3.2.3 Soil pollution

Soil pollution may occur due to contamination of the soil with toxic materials from local (e.g. waste dumps) or diffuse sources (atmospheric deposition).

4.3.2.4 Salinisation or alkalinisation

Salinisation or alkinisation due to a net increase of the salt content of the (top)soil leads to a productivity decline.

4.3.3 Deterioration of soil physical properties

4.3.3.1 Compaction

Compaction due to trampling or the weight and/or frequent use of machinery causes deterioration of the soil structure and water holding capacity.

4.3.3.2 Sealing and crusting

Sealing or crusting is the clogging of pores with fine soil material and development of a thin impervious layer at the soil surface obstructing the infiltration of rainwater which leads to the development of a water-repellent layer (e.g. beneath surface ash after forest fire).

4.3.3.3 Waterlogging

Waterlogging occurs when the soil is so wet that there is insufficient oxygen in the pore space for plant roots to be able to adequately respire.

4.3.3.4 Subsidence

Subsidence or downward movement of soils may occur naturally, for example if caves collapse, or as a result of activities such as mining. Subsidence of organic soils may occur due to drainage of peatlands or low lying heavy soils.

4.3.4 Loss of biological quality and productive capacity of soils

Loss of bio-productive capacity of soils may occur due to activities such as construction and mining that decrease soil microbial biomass and potential for agricultural productivity.

4.3.5 Degradation of soil water properties

4.3.5.1 Aridification

Aridification (long-term drying) which is often measured as a reduction of average soil moisture content may be caused by changes in water balance, lowering of water tables or reduced ground cover resulting in reduced agricultural production, soil degradation, ecosystem changes and decreased water catchment runoff.

4.3.5.2 Change in surface water quantity or quality

Change in the quantity of surface water such as altered flow regimes, peak flow, low flow, drying up of rivers and lakes or decline of surface water quality due to increased sediments and pollutants in fresh water bodies affect ecosystem function and agricultural productivity.

4.3.5.3 Change in groundwater level or quality

Change in groundwater and aquifer level such as lowering of groundwater table due to over-exploitation or reduced recharge of groundwater, or increase of groundwater table, e.g. due to excessive irrigation waterlogging and/or salinization or decline in ground water quality due to pollutants infiltrating into the aquifers change water cycling and recharge of surface water.

4.3.5.4 Wetland area buffering capacity

Reduction of the buffering capacity of wetland areas decreases the resilience of ecosystems to flooding, runoff, droughts and pollution.

4.3.6 Degradation of ecosystem structure and biodiversity

4.3.6.1 Reduction of vegetation cover and establishing settlements

Reduction in vegetative cover decreases habitats and biodiversity and increases the area of bare or unprotected soil with potential for erosion.

4.3.6.2 Loss of habitats

Loss of natural habitats occurs due to decreasing vegetation diversity in forest and agricultural lands and results in a decline in biodiversity.

4.3.6.3 Decline in biomass

Replacement of forest after clear-felling with secondary forest of reduced productivity results in lower biomass often with reduction in species diversity and reduced carbon stocks on that land.

4.3.6.4 Detrimental effects of fires.

Wildfires or prescribed burning affects forest (e.g. by slash and burn), bush, grazing and cropland (e.g. by burning of residues) can result in decline in aboveground biodiversity through loss of native species, including



palatable perennial grasses, spread of invasive species and diseases and decline in belowground species including earthworms and termites and microorganisms such as bacteria and fungi.

5 Guidelines for establishing good practices and monitoring their implementation

5.1 Objectives for good practice to combat land degradation and desertification

5.1.1 General

When developing a framework for identification of good practices the objectives should be clearly defined to ensure that efforts to combat land degradation and desertification will be practical and effective and will avoid the risk of adverse effects on sustainability locally or in other regions.

5.1.2 Objectives to consider when developing good practice

5.1.2.1 Maintain or improve productivity

Good practices should prevent further loss of productivity and improve yields in land that is already degraded. Long-term food productivity and future food security are threatened by soil degradation, loss of prime agricultural land to non-farm uses and other elements of land degradation.

NOTE Approximately 16 per cent of global agricultural land already has reduced yields due to degradation (WMO 2005).

5.1.2.2 Decrease vulnerability to climate variability

A framework for identifying good practices should consider ways to increase resilience of ecosystems and communities to climate variability, especially drought and extreme weather events which are recognized as major factors contributing to land degradation. Land degradation and desertification may increase vulnerability of ecosystems to climate extremes thus exacerbating the risk of further degradation.

5.1.2.3 Increase resilience to climate change

A framework for identifying good practice to combat land degradation should consider ways to increase resilience to the impacts of climate change and to mitigate the threat of future climate change. Climate change will add an additional pressure on natural and managed ecosystems, including agricultural, forestry and protected areas, that is predicted to exacerbate the risk of land degradation. Combating land degradation and desertification will contribute to climate change mitigation by decreasing carbon dioxide emissions as a result of loss of biogenic carbon.

5.1.2.4 Maintain or improve ecosystem services

A framework for identifying good practices should recognise ecological functionality in different ecosystems, value ecosystem services and protect or restore vulnerable natural and managed ecosystems. Land degradation and desertification cause a decline in the many goods and services provided by ecosystems including productivity for food and fibre, carbon sequestration potential, air quality and hydrological function.

5.2 Identifying applicable good practices

5.2.1 Identify regionally relevant land degradation and desertification drivers

Identify natural and anthropogenic drivers contributing to land degradation and desertification affecting the region (see Clause 4). These drivers may be associated with past, current or potential natural factors and human activities.

5.2.2 Legal requirements and land use restrictions

Identify legal requirements and land use restrictions applicable to the land use as appropriate and where relevant set internal performance criteria e.g. limitations on the amount of sediments in rivers or maintaining a specific area or habitat.

5.2.3 Criteria for good practices to combat land degradation and desertification

5.2.3.1 Basis for good practices

Using the principles set out in Clause 4, good practices should be developed to address drivers of land degradation and desertification identified in 4.2. These good practices should act to minimize the risk of land degradation and desertification and assist recovery of any existing land degradation by contributing to measures that are sustainable and maintain or improve the productive potential of the land, ecosystem structure and function and the quality of ecosystem services.

5.2.3.2 Criteria for good practices

Good practices should act to combat land degradation and desertification by:

- a) Preserving the productive characteristics and qualities of the land and soil;
- b) Conserving biodiversity within natural ecosystems, agricultural lands, and plantation forests including protecting endangered species;
- c) Conserving the integrity of waterways, watersheds and the quality of water;
- d) Managing the impacts of anthropogenic activities such as mining or urbanisation.

5.3 Planning and implementation of good practices

5.3.1 Framework for implementation of good practice

A framework for implementing good practices to combat land degradation and desertification consists of a cycle of action through:

- a) Plan
 - 1) Identify the land degradation problem which may be related to past or current practices
 - 2) Identify the drivers of land degradation including the impact of past/current practices
 - 3) Set objectives and targets
 - 4) Identify good practice appropriate to the situation and location
 - 5) Identify resources available and needed
 - 6) Develop an action plan based on the objectives, identified practices and resources
- b) Implement the good practice action plan
- c) Undertake monitoring to assess the impact of the action plan
- d) Periodically review the impact of the good practice action plan noting that improvements in land condition may take several years to be apparent

Modify or refine the practices and action plan for iterative improvements where indicated by the review

5.3.2 Implementing the action plan for good practice

5.3.2.1 General

Implementation of the action plan for good practices to combat land degradation and desertification should include active and ongoing cooperation between stakeholders at all levels of responsibility.

5.3.2.2 Stakeholders with regional responsibility

Those with regional responsibility should:

- a) Communicate good practices to land users and other stakeholders
- b) Encourage development of partnerships and collaborative activities
- c) Monitor availability of economic and human resources
- d) Where necessary, provide appropriate training and capacity building

5.3.2.3 Stakeholders with responsibility for local land use

Those with direct responsibility for local land use should:

- Implement good practices appropriate to their land based on the plan
- Work cooperatively with other land users and local community within the region

5.3.3 Monitoring the adoption and implementation of good practices

5.3.3.1 General

The awareness and adoption of good practices can normally be measured within a shorter time period than outcomes of the actions e.g. a decrease in the extent or severity of land degradation or desertification. Some outcomes of the implementation of good practices may take considerable time (e.g. decades) before being evident or fully effective. The outcomes may also result in changes off-site. Awareness and implementation of good practices and changes in land condition should be monitored.

5.3.3.2 Monitoring awareness and adoption of good practices

Relevant techniques for monitoring awareness and implementation of good practices may include:

- a) Land holder surveys across the region
- b) Verbal reporting
- c) Other discussions or records as part of regular on-going communication

5.3.3.3 Monitoring impacts of implementation of good practices for land degradation

Data should be collected at suitable and practical time intervals to monitor land, soil, water and biodiversity condition indicators appropriate to the local circumstances. Indicators of land degradation and desertification should be applicable to the local conditions. Where available indicators of land degradation defined by authoritative organisations such as UNCCD should be used and may be appended to this part of ISO 14055. Guidance for indicators of land degradation in non-arid lands may also be developed from these indicators or from other appropriate authoritative sources. Monitoring techniques may include:

- Direct reporting by land users.
- Use of remote sensing data for land cover e.g. using aerial or satellite imaging.

- Direct monitoring and measurement of indicators such as sediment loads or forest density.
- Review of critical incidents such as chemical spillages or landslides.

NOTE For forms of land degradation see 5.3.

5.3.4 Review

Based on the findings of the monitoring and measurement programme, the suitability, adequacy and effectiveness of the good practices should be evaluated as part of continual improvement. The programme of periodic review should be appropriate to the objectives, regulatory requirements and regional circumstances e.g. annual review. The results of the review should form the basis of iterative improvement in the good practice action plan and its implementation.

5.3.5 Communication

Communication should include the exchange of information relevant to the stakeholders and purpose. Characteristics of an effective communication strategy include:

- a) Direct communication with local groups
- b) Appropriate language and methods of communication e.g. face to face meetings
- c) Ensuring opportunities for informal two way conversations
- d) Utilizing existing networks
- e) Timeliness
- f) Inclusiveness by ensuring all interested stakeholders are consulted
- g) Reinforcement of messages
- h) Maintaining contact and being responsive
- i) Providing opportunities for sharing of experiences and lessons learnt to build collective knowledge
- j) Gathering and responding to feedback
- k) Recording outcomes of consultation
- I) Publication in reports or technical journals

Annex A

(informative)

Methodology used to develop the vocabulary

A.1 General

The importance of land degradation and desertification, because of their consequences to the environment and human health and activities, requires the use of a coherent and harmonized vocabulary that is easily understandable by all intended standard users and writers of future standards within this subject field.

Concepts are not independent of one another, and an analysis of the relationships between concepts in the field of land degradation and desertification and the arrangement of them into concept systems is a prerequisite of a coherent vocabulary. Such an analysis is used in the development of the vocabulary specified in this part of ISO 14055. Since the concept diagrams employed during the development process may be helpful in an informative sense, they are reproduced in Figures A.4 and A.5.

A.2 Concept relationships and their graphical representation

A.2.1 General

In terminology work the relationships between concepts are, as far as possible, based on the hierarchical relation because it enables the most economical description of a concept. In this annex, there are indicated three primary forms of concept relationships: the hierarchical generic (see A.2.2), and partitive (see A.2.3) and the non-hierarchical associative (A.2.4).

A.2.2 Generic relation

Subordinate concepts within the hierarchy inherit all the characteristics of the superordinate concept and contain descriptions of these characteristics, which distinguish them from the superordinate (parent) and coordinate (sibling) concepts, e.g. the relation of touch pad, computer mouse and light pen to pointing device.

Generic relations are depicted by a fan or tree diagram without arrows (see Figure A.1).

Example from ISO 704:2009 (5.5.2.2.1)

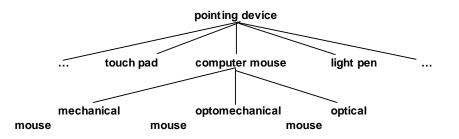


Figure A.1 — Graphical representation of a generic relation

A.2.3 Partitive relation

Subordinate concepts within the hierarchy form constituent parts of the superordinate concept, e.g. mouse button, mouse ball, circuit board, mouse cord, x-axis roller, y-axis roller, infrared emitter, infrared sensor and infrared wheel may be defined as parts of the concept optomechanical mouse. In comparison, it is

inappropriate to define red cord (one possible characteristic of mouse cord) as part of an optomechanical mouse.

Partitive relations are depicted by a rake without arrows (see Figure A.2). Singular parts are depicted by one line, multiple parts by double lines.

Example from ISO 704:2009 (5.5.2.3.1)

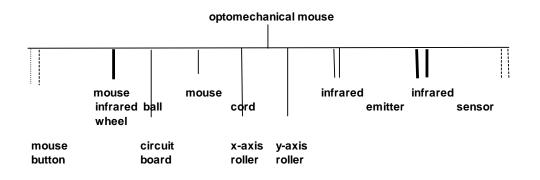


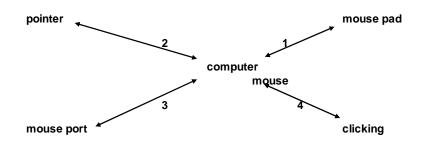
Figure A.2 — Graphical representation of a partitive relation

A.2.4 Associative relation

Associative relations cannot provide the economies in description that are present in generic and partitive relations but are helpful in identifying the nature of the relationship between one concept and another within a concept system, e.g. cause and effect, activity and location, activity and result, tool and function, material and product. Besides, associative relations are the most commonly encountered in terminology practical work, as they correspond to the concepts relations established in the real world.

Associative relations are depicted by a line with arrowheads at each end (see Figure A.3).

Example from ISO 704:2009 (5.6.2)





A.3 Concept diagrams

Figures A.4 and A.5 show the concept diagrams on which the thematic groups of the land degradation and desertification vocabulary are based.

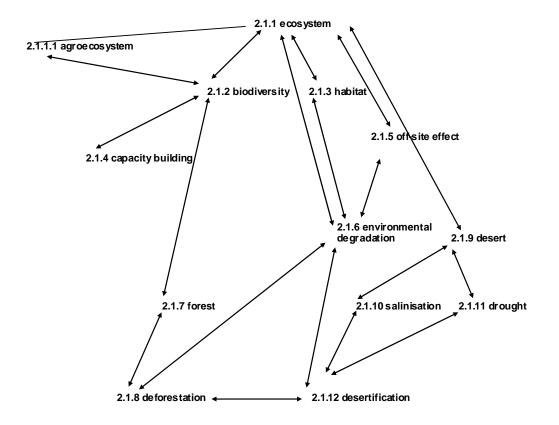


Figure A.4 — 2.1 General terms related to combating land degradation and desertification

ISO/TC 207 N1115

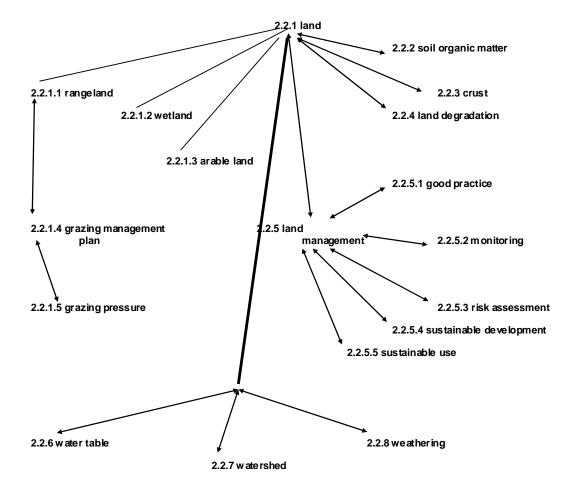


Figure A.5 — 2.2 Terms related to land (Need to edit to include additional T&D)

Annex B

(informative)

Natural factors contributing to land degradation

B.1 General

A range of natural factors can make landscapes more vulnerable to degradation and when combined with human activities this risk can result in varying degrees of land degradation and desertification from which recovery is very slow or impossible. Climate and extreme weather events exerts a strong influence over vegetation type, biomass and diversity. Precipitation and temperature determine the potential distribution of terrestrial vegetation and constitute the principal factors in the genesis and evolution of soil. Precipitation also influences vegetation production. In wet climates precipitation supports growth of rich forests but if these are cleared, intense precipitation can lead to landslides and water erosion. In dryer environments precipitation controls the spatial and temporal use of land for grazing and when precipitation is very low favours the nomadic lifestyle.

Vegetation cover becomes progressively thinner and less continuous with decreasing annual rainfall. Dryland plants and animals display a variety of physiological, anatomical and behavioural adaptations to moisture and temperature stresses brought about by large diurnal and seasonal variations in temperature, rainfall and soil moisture. The generally high temperatures and low precipitation in the dry lands lead to poor organic matter production and rapid oxidation. Low organic matter leads to poor aggregation and low aggregate stability leading to a high potential for wind erosion. The severity, frequency, and extent of erosion are likely to be altered by changes in rainfall amount and intensity and changes in wind.

Changes in vegetation cover are likely to result from short-term changes in weather and also climate change. In turn this will likely affect SOM dynamics and vulnerability to erosion. Volcanic eruptions can cause local land degradation due to the deposition of lava and change in surface soil structure and permeability and damage to vegetation. In the longer term volcanic soils can become highly fertile.

B.2 Weather and climatic factors

B.2.1 Climate variability and change

Weather and climate are underlying drivers of land degradation, in both arid/ semi-arid regions and non-arid regions. Climatic stresses include high soil temperature, seasonal excess water, short duration low temperatures, seasonal moisture stress and extended moisture stress. Drought is a natural event originating from a deficiency of precipitation that result in a water shortage for some activities or groups. It is the consequence of a reduction in the amount of precipitation over an extended period of time, usually a season or more in length, often associated with other climatic factors - such as high temperatures, high winds and low relative humidity - that can aggravate the severity of the event. Flooding resulting from high seasonal rainfall is also a major driver of land degradation, especially in combination with topographical features such as slope and poor soil structure. Elements to be considered in developing good practices to reduce the risk of land degradation and desertification include intense or extreme rainfall events, floods, droughts, dust (storms, hazards e.g. health, transport effects), ecological productivity brought about by changes in climatic and weather factors such as temperature, rainfall, wind speed, solar radiation, evaporation and environmental change including climate change.

Changes in weather and climate factors, in particular temperature and rainfall has profound impacts on the bio-functionality of land and/or soil quality. These are manifested by changes during the cropping season (planting date), frost incidence (cold spells), reduced soil microbial activity, reducing vegetation cover, limited water resources as well as changes in land-use practices (e.g. conversion of lands into other uses) and depletion of soil nutrients. For instance, in drylands, a shift in the onset of planting dates due to climate change has been reported. Erosional features due to loss of biomass and vegetative cover are a consequence of erratic and highly variable rainfall. Similarly changes in the river flow regime will impact on

potential stream sediment loading and the availability of water for irrigation. Ecosystems integrity and services are therefore negatively impacted leading to overall loss in environmental quality.

B.2.2 Extreme rainfall events

Rainfall events that can generally give rise to serious episodic events (e.g. overland flow and runoff) involve intensity of precipitation; duration of precipitation; the wetness of the ground and the response of the rainfall catchment. Runoff water loses will result in limited water availability to plants.

B.2.2.1 Drought

Higher evapotranspiration and more sunshine hours (solar radiation) increase the occurrence/prevalence of droughts in many ecological settings. For example highly variable and seasonal precipitation and dry spells bring about limited water resources to sustain crops, with subsequent effects on poverty and reduced fibre production and consequently the livelihoods of most communities.

B.2.2.2 Floods and storms

Floods emanate from intense rainfall events, whereby the soil infiltration capacity is exceeded. Land use change which denudes cover may lead to soil surface crusting, poor soil structure and hence less infiltration. Floods can lead to water erosion, landslides, damage of property, infrastructure and general well-being. Some floods are associated with storms like hurricanes, sea rises and other extreme events. Globally, such events are predicted to increase with climate change. It is not only human security that is impacted, but living conditions in low lands subject to periodic flooding are also adversely affected. In drylands, the shift to intense rainstorms from generally well-spread rains, is causing degradation in terms of direct loss of agricultural production as well as moisture stress and crop failures. Health related challenges exist e.g., fever, malaria and other related water borne diseases; as well as provision of adequate sanitation.

B.2.3 Extreme temperature events

B.2.3.1 Heat waves

Heatwaves are predicted to increase globally due to the effects of climate variability and change (IPCC 2007), as well as urbanisation e.g. urban heat islands. The confined urban setting has a lot of waste energy in the form of heat; as well as the closing of the atmospheric windows by greenhouse gases, lead to a net heating of the globe. Some of the indicators of climate change, are temperature increase, with adverse impacts on people, their living environment, biodiversity as well as water resources use. Heatwaves have led to several deaths, especially of the elderly. In addition, heatwaves put a huge pressure on electricity consumption (hence has high carbon output). Heatwaves, as one of the extreme events under climate change, pose challenges in many spheres of life. High temperatures negatively affect daily livelihood activities (e.g. productivity decline due to inability to work under extreme day temperatures). This then leads to food insecurity and decreased livelihood assets such as low yields, poverty, malnutrition, diseases

B.2.3.2 Frosts and cold spells

Cold spells generally caused by weather systems typified by cold air masses which may occur especially during the winter season. These cold air masses negatively affect ecosystem goods and services; For example frost heaves impacts on agricultural productivity leading to crop failure and mortality of livestock in particular their young ones (e.g. calves, lambs, kids). In the Polar and Arctic regions extreme cold can lead to loss of human life. Similarly in some cold regions provision of services (e.g. frozen water pipes, transport) is retarded. In colder climates cold spells leads to increased cost of maintenance of daily living cost and provision of services (e.g. increased use of energy consumption, clearing snow from roads. The cold spells in some regions leads to most people homeless and often fatalities due to hypothermia disease.

B.3 Topography

Slope is a major driver of land degradation where land management practices for agriculture, urban development and mining disturb natural ecosystem stability, particularly in high rainfall regions (World Bank 2008). Good forest management practices can protect against land degradation through land slippage or



landslides on steep slopes. Retaining forest ecosystems on slopes can also play a key role in adaptation to climate change through their greater stability and resilience to extreme weather events such as heavy rainfall. For example, landslides occur most frequently in areas of steep slopes, deep highly erodible soils, weathered and jointed bedrock, usually after periods of intense and prolonged rainfall. They can be triggered by earthquakes. In addition to deforestation and removal of vegetation cover, undercutting during infrastructure development and the weight of large buildings can increase the risk of landslides.

B.4 Soil properties

The vulnerability of soil to degradation, including erosion, depends on physical, chemical and biological properties, including:

- a) Soil physical properties
 - 1) Soil texture.
 - 2) Soil structure.
 - 3) Water holding capacity
 - 4) Soil bulk density and porosity
 - 5) Permeability and hydraulic conductivity
 - 6) Drainage properties
- b) Soil Chemical properties
 - 1) Soil fertility
 - 2) Nutrients
 - 3) pH
 - 4) Electrical conductivity
 - 5) Cation exchange capacity and base saturation
 - 6) Salinisation and sodicity
- c) Soil biological properties
 - 1) Soil microorganisms
 - 2) Soil flora and fauna
 - 3) Soil organic matter (soil carbon)

B.5 Natural disasters

B.5.1 Wildfires

Wildfires, which may be caused naturally or by humans, with impacts on natural environments and loses to both property and lives. For example, the burning veldt is direct loss of vegetation, which implications on land use and resources availability. These directly contribute to loss and damage, land use change and forestry. Fires tend to occur in seasonally distinct climates e.g. wet followed by dry, resulting in aerosols (smoke) which may be chemically loaded (pollution). The meteorological conditions and vegetation type/state (e.g. fuel load) may be contribute to the intensity of the fires, which then influences nutrient and population dynamics and the resulting ecosystem.

B.5.2 Volcanic eruptions

(Drafting note: Dr Bambang Setiadi to provide text).

Annex C

(informative)

Anthropogenic factors contributing to land degradation

C.1 General

Urbanisation, infrastructure development such as roads and replacement of vegetation with hard surfaces and buildings, and agriculture all affect the resilience of landscapes and ecosystems to degradation. Agriculture occupies more land area than any other land use and has caused varying degrees of land degradation problems in many regions of the world. The change of land use from forest, savannah or grassland ecosystems has changed the integrity and functioning of ecosystems. Agriculture has brought removal of vegetation, tillage and cultivation, burning, the introduction of new plant and animal species, and the addition of new agrochemicals to the ecosystems. In arid and semi-arid regions natural factors (See Annex B) often make the regions vulnerable to degradation when human activities disturb the fine balance in ecosystems. In more productive regions, farming systems focussed on developing high yielding varieties of crops, intensive tillage, and use of chemical pesticides and herbicides have also caused problems including:

- Excessive disturbance through mechanical tillage
- Declining stocks of soil carbon
- Degradation of soil biological health and soil microbial populations
- Reduced soil moisture storage
- Overreliance on mineral fertilisers
- Poor water infiltration and increased runoff
- Compaction and poorly developed root systems
- Unsustainable levels of nutrient loss.

Interaction between natural and anthropogenic drivers of land degradation is complex, involving biophysical, social and economic factors. Poorer people, for whom food production is often an immediate need, are likely to be farming the steeper land, shallower soils, less fertile soils and in areas of lower rainfall (World Bank 2003). These fragile environments are more susceptible to land degradation and the poorer people have less capacity to adopt long-term sustainable land management practices and can be caught in a cycle of land degradation, poverty and decreasing food security (ODG 2006).

C.2 Land Use Change

Loss of forest cover commonly results in loss of other native plants and animals and consequently degradation of the health and integrity of regional ecosystems with downstream effects on ecosystem services, e.g. in the situation where forests along waterways are removed. The amount of forest cleared per year since 2000 remains high at 13 million ha per year on average with the net area of primary forests having decreased by 40 million ha since 2000 as the pressure for land other uses increases (FRA 2010). The main driver of forest loss globally is expansion of agricultural land, which occurs from small scale farmers to large multinational companies. Other drivers of deforestation include expansion of infrastructure and mining. Deforestation can have broad environmental impacts including adding to greenhouse gas emissions, loss of biodiversity, soil erosion and changed hydrology that can potentially cause salinization. Conversion of natural grasslands or permanent pasture to cultivation also results in a net loss of soil organic carbon in rangelands.

C2.1 Deforestation

Loss of forest land leads to exposure of soil to agents of land degradation such as surface run off that could lead soil and nutrient loss. Deforestation results in a net loss of terrestrial carbon stocks to the atmosphere as carbon dioxide and soil carbon stocks. A particular case is the clearing of forests and draining of peatlands affecting the large stocks of carbon and increasing greenhouse gas emissions directly and indirectly through increase in wildfires.

C.3 Poor Forest management

Incorrect choice of plant species for afforestation could lead to ecosystem imbalance such as ground water mining by eucalyptus trees and loss in habitat of certain flora and fauna. Improper schedule of felling and poor management of resulting litter may lead to unsustainable production. Forest degradation often has driving forces related to land use and management, including unsustainable and illegal logging, over-harvest of fuel wood and non-timber forest products, overgrazing, human- induced fires, and poor management of shifting cultivation. In contrast, bush encroachment resulting from abandonment of over-used land leads to recolonisation of an area by less desirable plant species. Increase in invasive species that compete with native species can result in depletion of soil nutrients and loss of biodiversity.

C.4 Poor Agricultural Practices

C.4.1 Overgrazing

Overgrazing removes the vegetation cover that protects the soil and acts to bind soil aggregates to conserve moisture. Thus, overgrazing predisposes soil to wind and water as agents of erosion. The combination of overgrazing and a variable climate increases the risks of land degradation, particularly in arid and semi-arid regions. However, climate variability also makes it difficult to define good practices such as managing a safe carrying capacity for livestock, because of the dependency of pasture growth on drought and other climate factors. When droughts affect livelihoods, the options available to poor farmers and herders for adoption of more good land management practices, such as conservative stocking, is limited and over-grazing is more likely to cause degradation at a time when the landscape is most vulnerable.

C.4.2 Over cultivation

The area of crop production globally is 0.23ha/person but in low income countries is 0.17ha/person, in middle income countries 0.23ha/person and in high income countries 0.37ha/person (FAO 2011). The pressure on land is higher in the poor income countries even though they are more dependent on the land for the food security. High production and more intense land use can cause environmental degradation through loss of biodiversity, soil erosion and pollution of the ecosystems including water resources. The practice of frequently cultivating and growing crops more rapidly than the soil can recuperate, leading to a decline in soil quality and productivity. Ploughing is frequently considered necessary to loosen the soil to improve aeration and infiltration through it, yet all too often the effect is just the reverse. The weight of the tractors causes the soil to become compact thus reducing water infiltration which makes the soil more susceptible to erosion. In turn, nutrient decline is a potentially serious outcome from soil erosion, and although this can be overcome by adding in nutrients, this can be expensive and requires good land management practices.

A cycle can develop in crop production where poor quality soil (possibly already degraded by over-cultivation) results in diminishing access to land and water; there is then pressure to intensify use on low fertility soils or expansion of land use onto poorer quality soils which in turn degrades the soil and water resource and sets up a reinforcing cycle of degradation.

C.4.3 Salinization

Poor irrigation practices lead to accumulation of salts in the root zone thus causing toxicity and deprivation of soil moisture to plants. Poor land drainage can lead to ground water table encroachment into the root zone.

C.4.4 Burning biomass

Burning in slash-and-burn agriculture may lead to uncontrolled veld fires. Practices such as prescribed fires for control of pest and weeds in rangeland can lead to wild fire. Wildfires directly impact on upland ecosystem services through damage caused to the vegetation, peat and soils, which results in loss of valuable habitat and associated wildlife alongside carbon release.

C.5 Mining

Exploration, mine development and dumping of barren waste degrade habitats of flora and fauna and prohibit alternative land use such as forestry, agriculture or leisure. Pollution from heavy metals or reagents used in mining operations is a land degradation risk for significant areas, particularly in developing countries. Mining also leads to depletion and degradation of surface water, ground water and aquifers due to drilling.

C.6 Demographic changes

Demographic trends such as population growth and urban expansion into better quality lands and socioeconomic circumstances that result in growing demand for food and fibre can increase the pressure towards unsustainable land management. Population pressures exacerbate the risk of climate change in increasing the vulnerability of landscapes to climate change, both directly through changes in weather patterns and extreme events, and indirectly through limiting alternative food supplies for vulnerable peoples. Increase in population leads to over exploitation of natural resources such as water, flora and fauna and soil. Pollution also may also results from the livelihood activities of population. Inappropriate agriculture and human settlement policies and inappropriate implementation of well formulated policies lead to land degradation. War, refugee and nomadic population dynamics can lead to local dense populations leading to over-exploitation of vulnerable ecosystems.

Annex D

(informative)

Key sources of additional relevant information

NOTE: This Annex is under development and comments are invited on its need.

D.1 ISO standards and reports

D.2 International conventions and guidance

D.2.1 UNCCD

- D.3 Examples of national guidance and documents
- D.3.1 National standard/guidelines for China

D.3.2 National standard/guidelines for Egypt

NOTE Examples of national standards for countries are illustrative only and do not reflect the relative value over other country standards

D.4 Reports and technical papers

Bridges, E.M., I.D. Hannam, L.R. Oldeman, F.W.T. Pening de Vries, S.J. Scherr, and S. Sompatpanit (eds.) (2001). *Responses to Land Degradation*. Proc. 2nd. International Conference on Land Degradation and Desertification, Khon Kaen, Thailand. Oxford Press, New Delhi, India.

Lal R. (ed) (2002). Encyclopedia of Soil Science. (Marcel Dekker, New York).

FAO (2013). Land resources- Sustainable Land Management. <u>http://www.fao.org/nr/land/sustainable-land-management/en/</u>.

FAO (2011). The state of the world's land and water resources for agriculture- Managing systems at risk. Summary report. Food and Agriculture Organization of the United Nations. Rome 2011.

FRA (2010). Global Forest Resources Assessment. FAO, Rome. fra@fao.org

GEF (2006). Land degradation as a global environmental issue: A synthesis of three studies commissioned by the Global Environment Facility to strengthen the knowledge base to support the land degradation focal area. GEF/C.30/Inf.8, November 15 2006.

Lal R. and Stewart B.A. (eds) (2013). "Principles of Sustainable Management in Agroecosystems". (CRC Press, Boca Raton, London, New York).

Liniger, H., Studer, R. M., Hauert, C. and Gurtner, M. (2011). Sustainable Land management in Practice. Guidelines and best practices for Sub-Saharan Africa. TerrAfrica, World Overview of Conservation Approaches and Technologies (WOCAT) and Food and Agricultural Organization of the United Nations (FAO).

McKeon G.M., Hall W.B., Henry B.K., Stone G.S. and Watson I.W. (2004). *Pasture degradation and recovery in Australia's rangelands: Learning from History.* NRSc publishing, Queensland Natural Resources, Mines & Energy.

MA (2003). *Millennium Ecosystem Assessment: Ecosystems and Human Well-being - A framework for assessment.* World Resources Institute, Washington DC.

ODG (2006). Global impacts of land degradation. Overseas Development Group. University of East Anglia, Norwich, United Kingdom. A report prepared for the GEF STAP. Global Environmental Facility.

Pagiola, S (1999). The global environmental benefits of land degradation control on agricultural land. World Bank Environment paper No 16. The World Bank, Washington D.C.

UNCCD (2011). Land and soil in the context of a green economy for sustainable development, food security and poverty eradication. The Submission of the UNCCD Secretariat to the Preparatory Process for the Rio+ 20 Conference. Revised Version 18 November 2011

United Nations (1987). <u>Report of the World Commission on Environment and Development</u>, General Assembly Resolution 42/187, 11 December 1987

World Bank (2003). World development report 2003: sustainable development in a dynamic world. The World Bank, Washington DC.

World Bank (2008). Sustainable Land Management Sourcebook. The World Bank, 1818 H Street NW Washington DC 20433. ISBN 978-0-8213-7432-0 — ISBN 978-0-8213-7433-7.

Bibliography

- [1] Food and Agricultural Organization (FAO) (2008) Global land assessment of degradation.www.fao.org
- [2] Food and Agricultural Organization (FAO) (2011). The state of the world's land and water resources for agriculture- Managing systems at risk. Summary report. Food and Agriculture Organization of the United Nations. Rome 2011.
- [3] FRA (2010). Global Forest Resources Assessment. FAO, Rome. fra@fao.org
- [4] World Meteorological Organisation (WMO) (2005) Climate and Land degradation.
- [5] UNCCD
- [6] ISO 14001, Environmental management systems—Requirements with guidance for use
- [7] ISO 14004, Environmental management systems—General guidelines on principles, systems and support techniques
- [8] ISO 14005, Environmental management systems—Guidelines for the phased implementation of an environmental management system, including the use of environmental performance evaluation
- [9] ISO 14015, Environmental management—Environmental assessment of sites and organizations (EASO)
- [10] ISO 14031, Environmental management—Environmental performance evaluation—Guidelines
- [11] ISO 14050, Environmental management—Vocabulary
- [12] ISO 14063, Environmental management—Environmental communication—Guidelines and examples
- [13] ISO 19011, Guidelines for quality and/or environmental management systems auditing
- [14] ISO 26000, Guidance on social responsibility
- [15] World Bank (2003). World development report 2003: sustainable development in a dynamic world. The World Bank, Washington DC.